

Project Notes:

This design has been prepared for engagement and cost estimation.

This design is still subject to Council approval.



Designer Comments:

- Primary change is providing a narrower intersection which reduces motorist speeds and pedestrian crossing distance.
- 2. Intersection has also been realigned to provide additional on-street parking, which also calms traffic when occupied.
- 3. Tactile pavers and lines marking changes have also been included to improve traffic flow and zebra crossing safety.

Old South Road

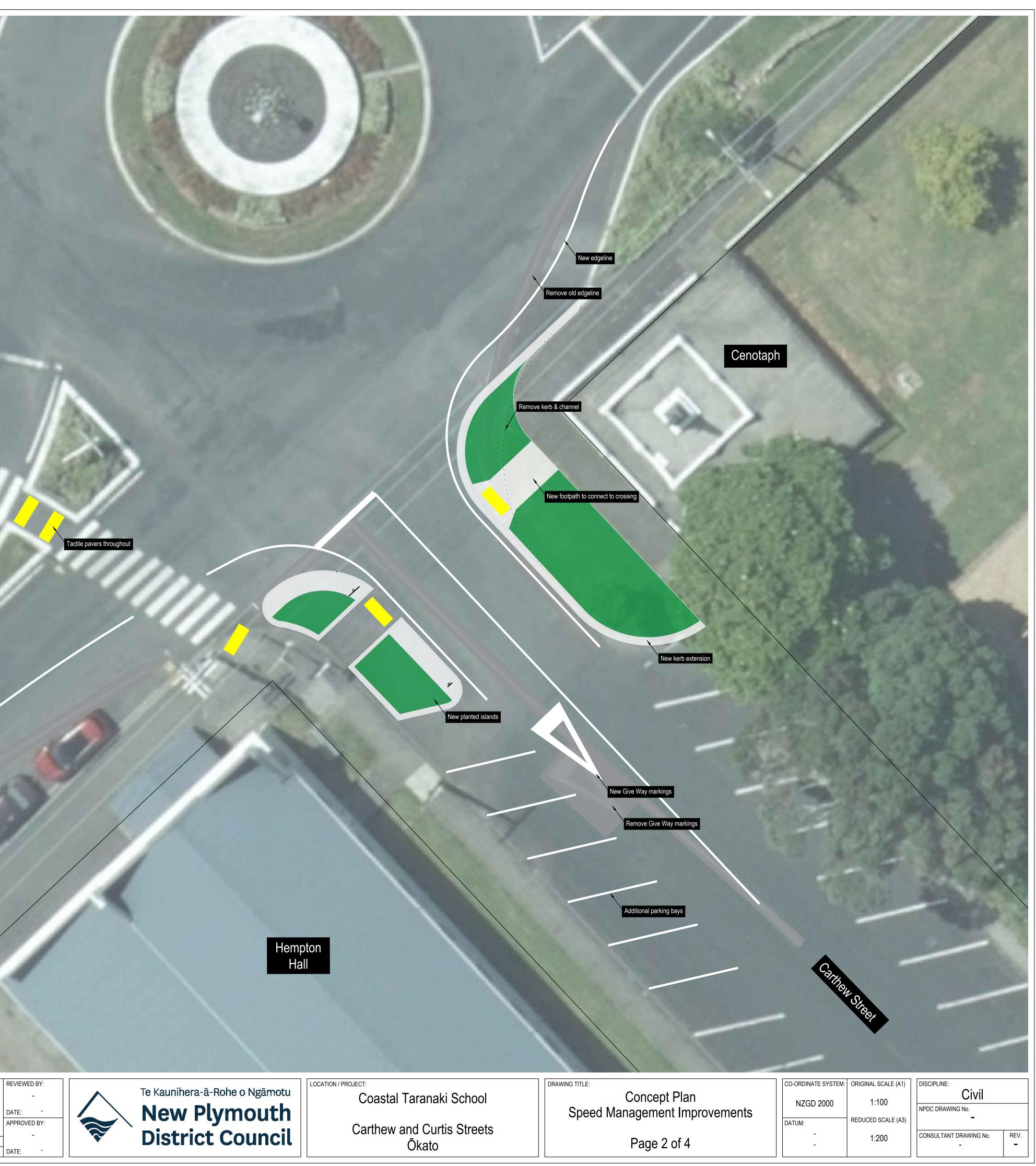


New edgeline

Remove old edgeline

Remove laneline

			16		1	1 11	1.31		e faire	and the second	
						CONSULTANT:		BY	DATE	CLIENT:	RE
							FIELDWORK	-	-		
							DESIGN	-	-		
2	Amended to remove SH works	DJB	-	_	_		DRAWN	DJB	Oct23	NPDC	AP
							DSG VERIFIER	-	-	•	
3	Addition of refuge island	DJB	-	-	-		DWG CHECK	-	-	CONTRACT No.	1
REV No.	REVISION DESCRIPTION	BY	CHK	APPD	DATE	CONSULTANT JOB No	APPROVED	-	-	PROJECT No.	DA

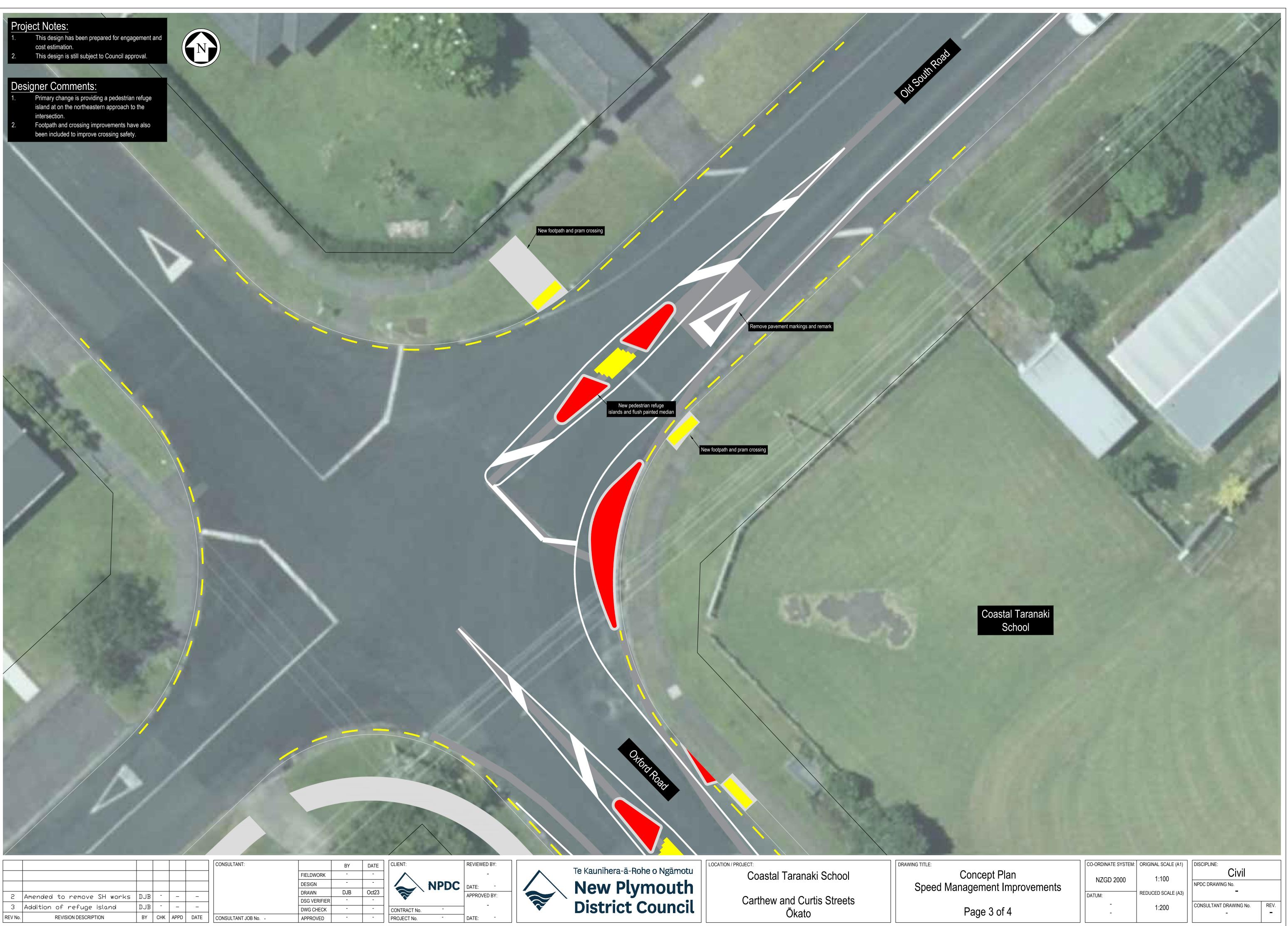


DO NOT SCALE OFF DRAWING

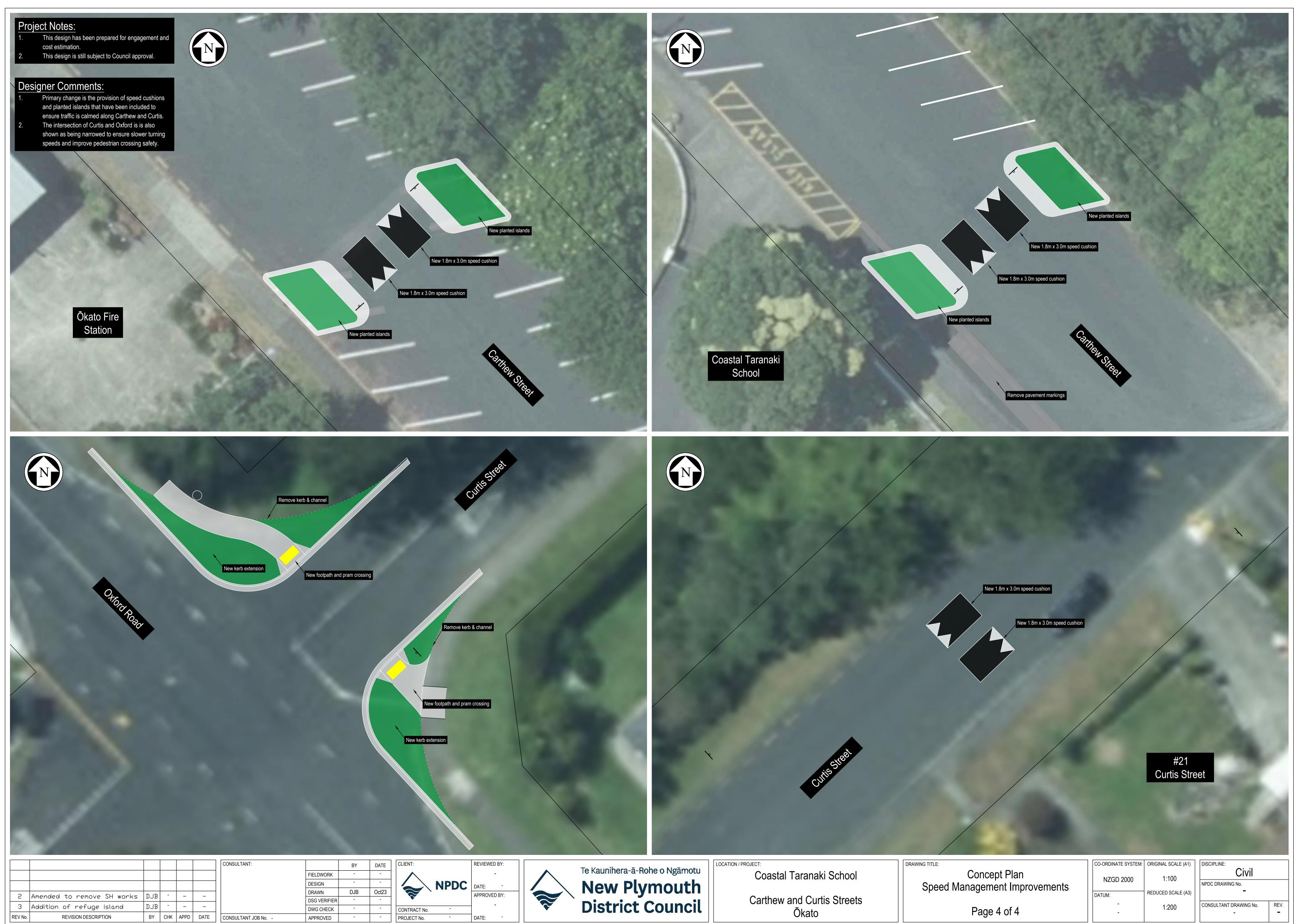
DO NOT SCALE OFF DRAWIN



- island at on the northeastern approach to the intersection.
- been included to improve crossing safety.



DO NOT SCALE OFF DRAWING



DO NOT SCALE OFF DRAWING