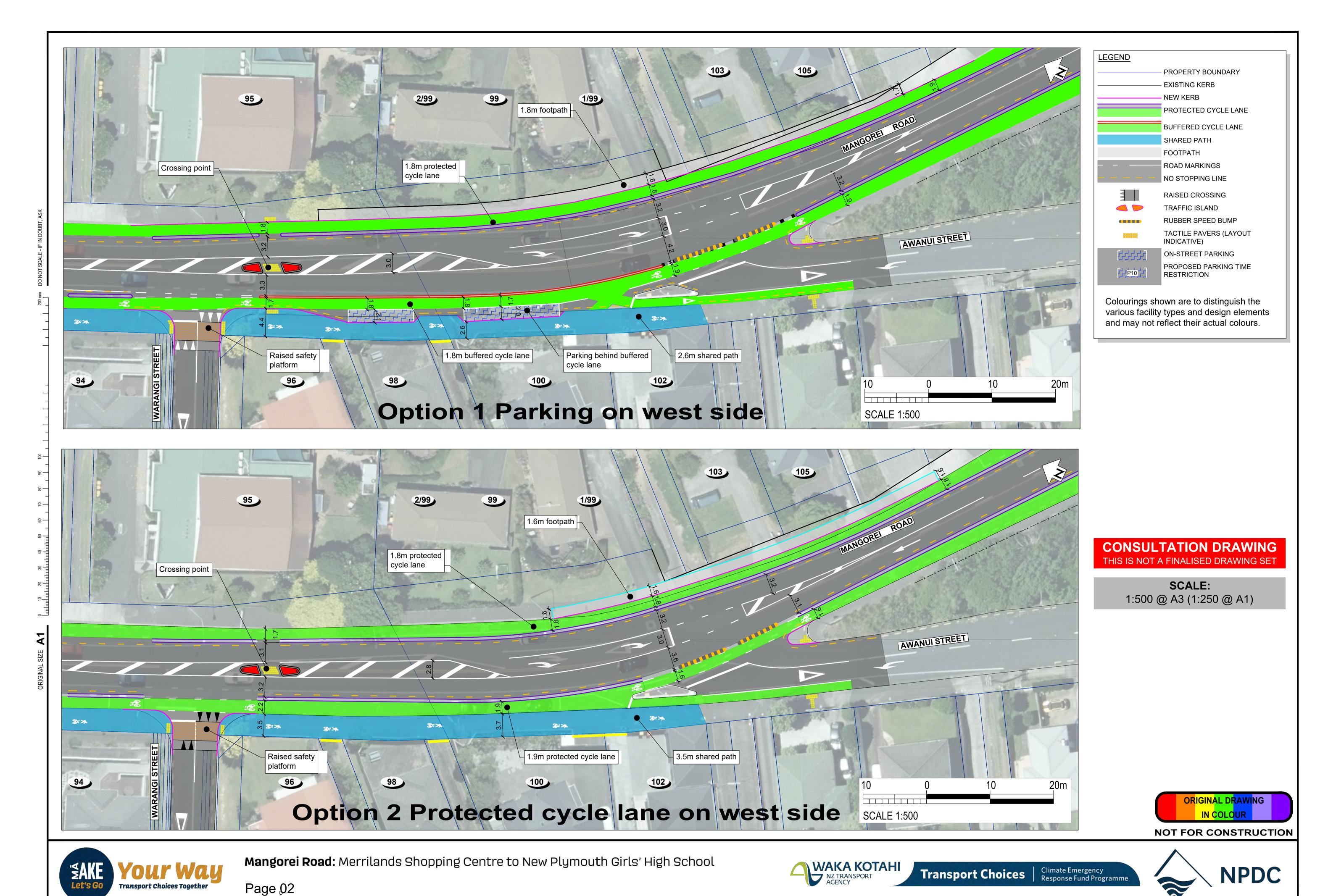
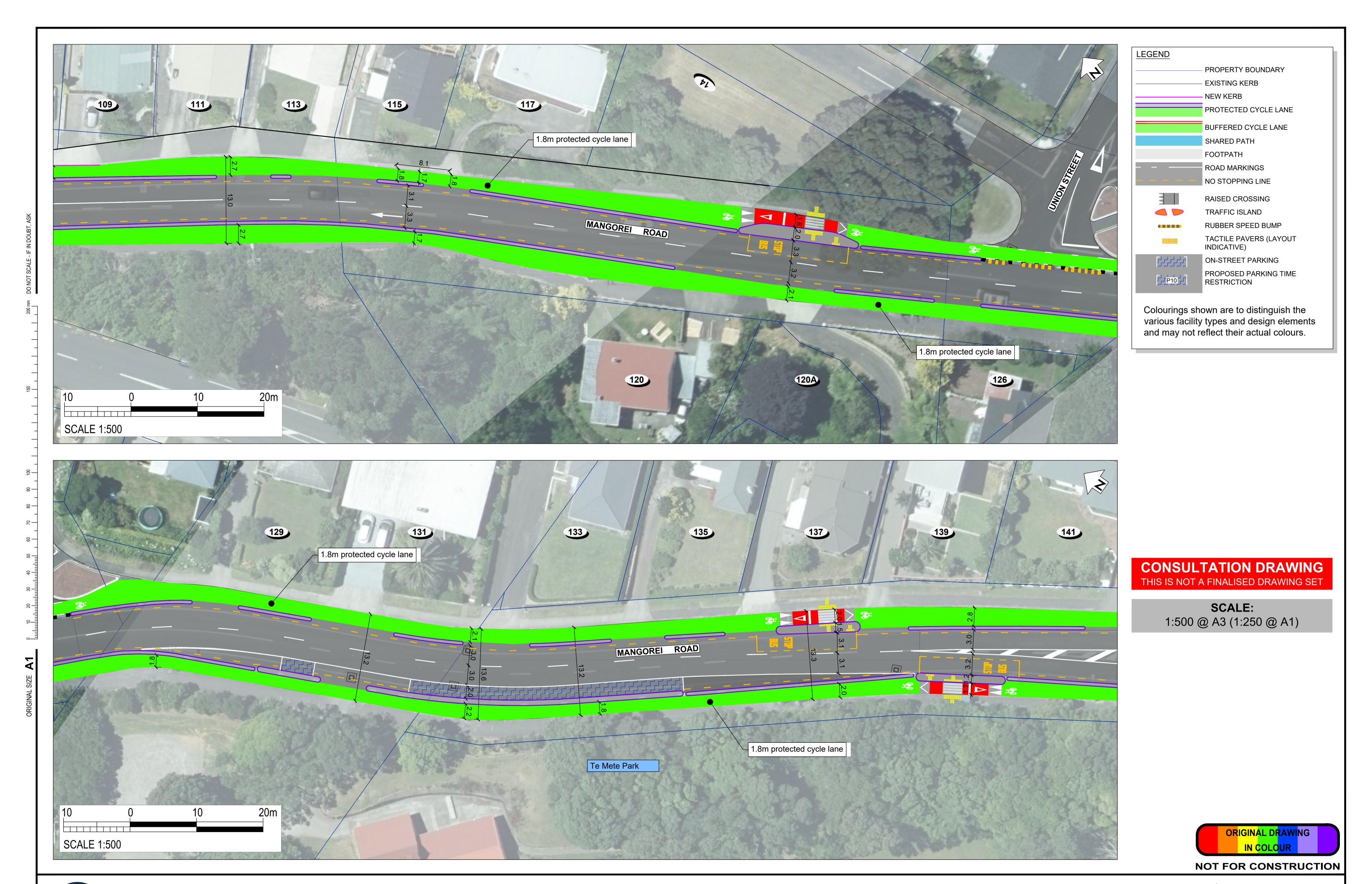


COPYRIGHT © THESE DRAWINGS SHALL ONLY BE USED FOR THE PURPOSE FOR WHICH THEY WERE SUPPLIED. ANY RE-USE IS PROHIBITED AND NO PART OF THIS DOCUMENT MAY BE REPRODUCED OR DISTRIBUTED WITHOUT THE WRITTEN PERMISSION OF NEW PLYMOUTH DISTRICT COUNCIL.



GHT © THESE DRAWINGS SHALL ONLY BE USED FOR THE PURPOSE FOR WHICH THEY WERE SUPPLIED. ANY RE-USE IS PROHIBITED AND NO PART OF THIS DOCUMENT MAY BE REPRODUCED OR DISTRIBUTED WITHOUT THE WRITTEN PERMISSION OF NEW PLYMOUTH DISTRICT COUNCIL



WAKA KOTAHI NZ TRANSPORT AGENCY Transport Choices | Climate Emergency Response Fund Programme

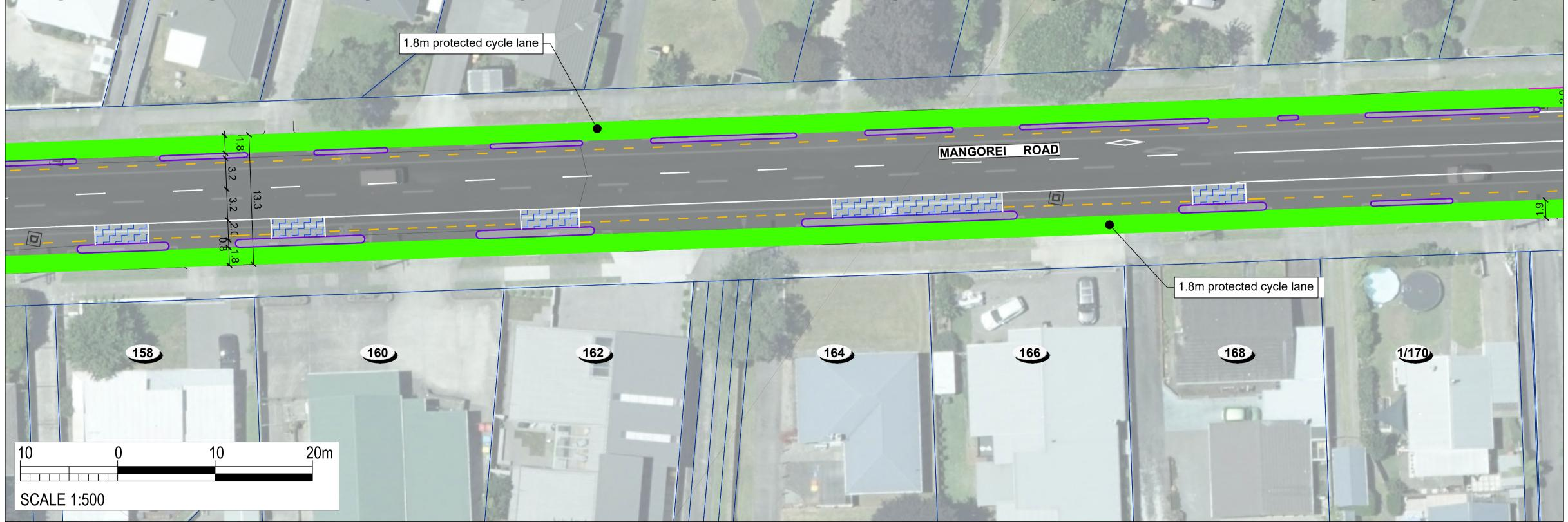
SAKE

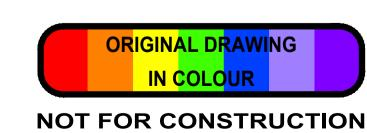
YOUT Way
Transport Choices Together

CONSULTATION DRAWING THIS IS NOT A FINALISED DRAWING SET

SCALE:

1:500 @ A3 (1:250 @ A1)







Mangorei Road: Merrilands Shopping Centre to New Plymouth Girls' High School

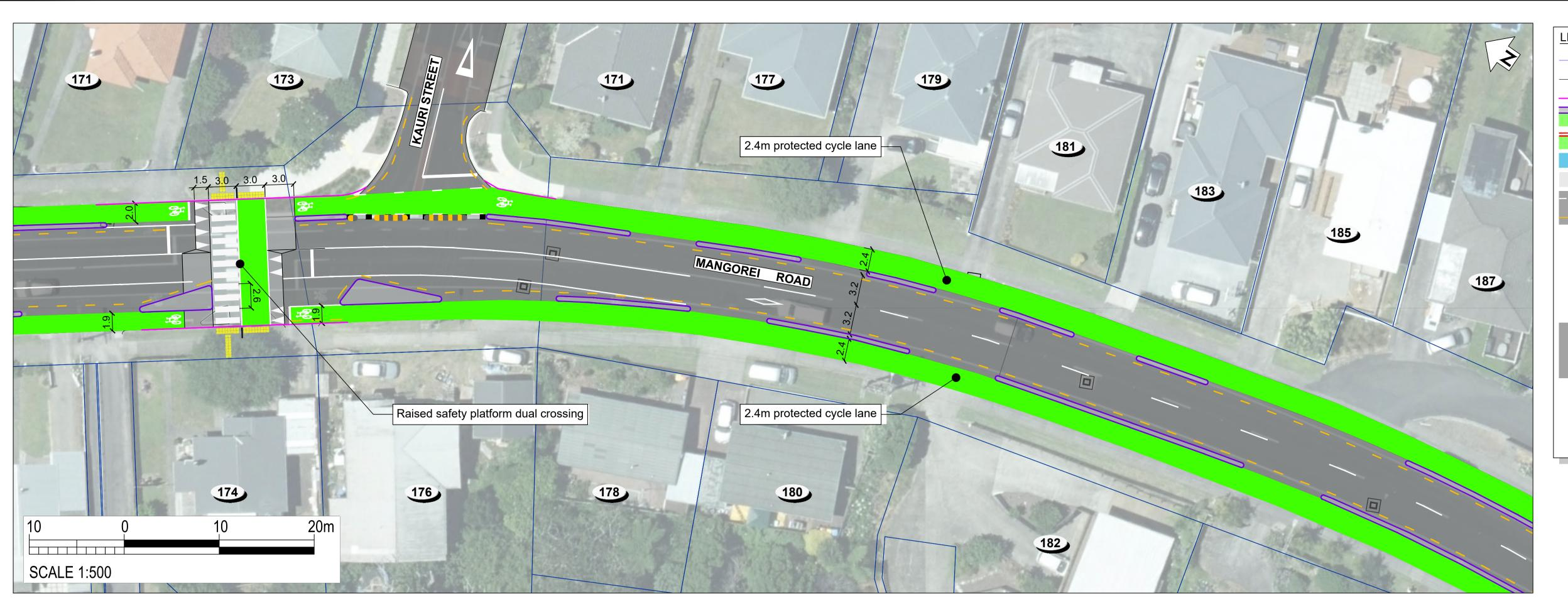
Page 04

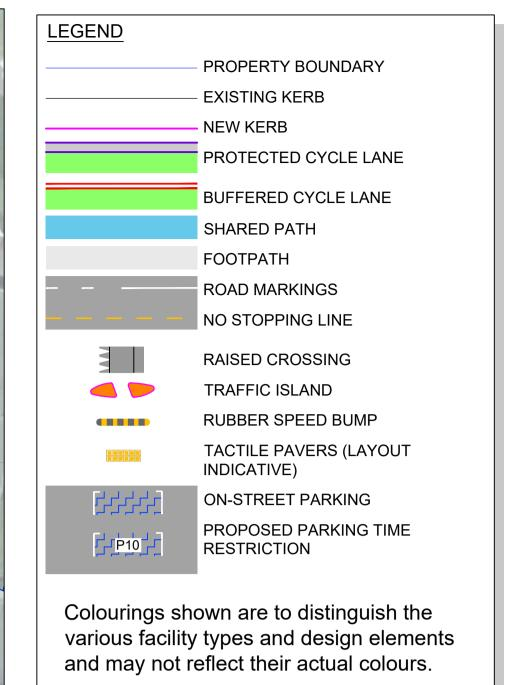


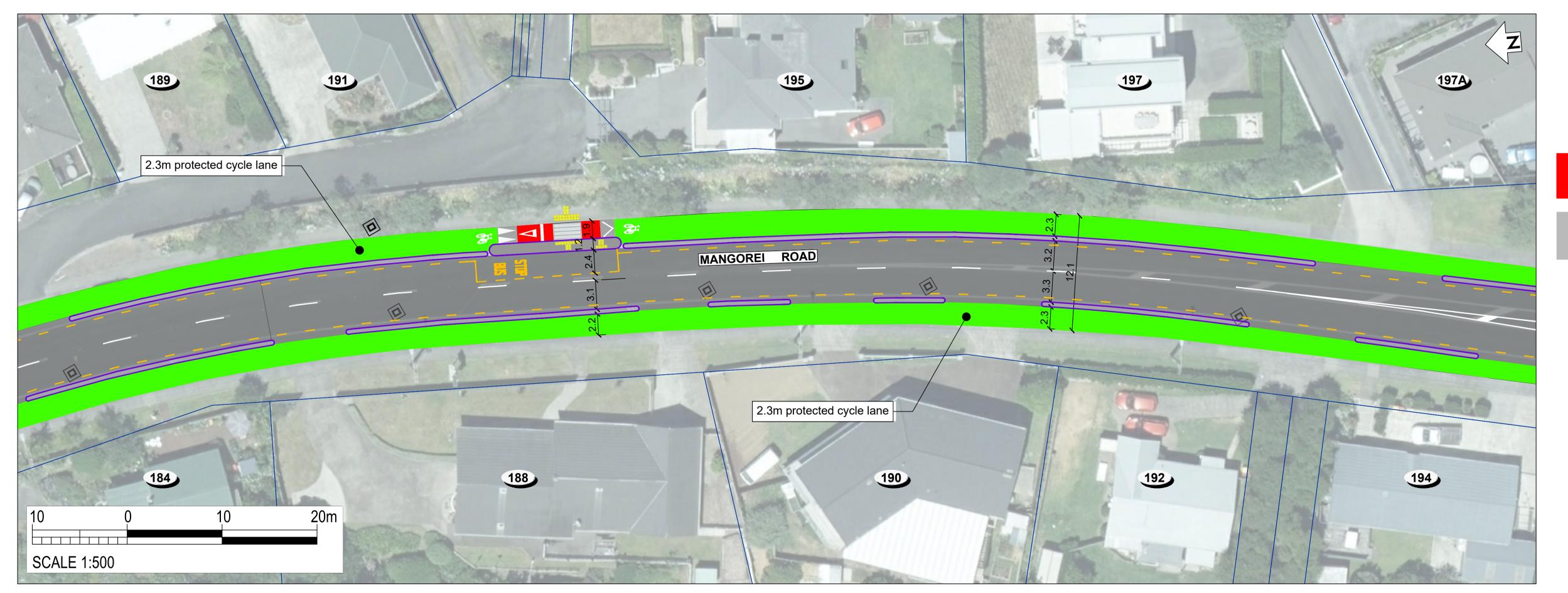












CONSULTATION DRAWING
THIS IS NOT A FINALISED DRAWING SET

SCALE:

1:500 @ A3 (1:250 @ A1)





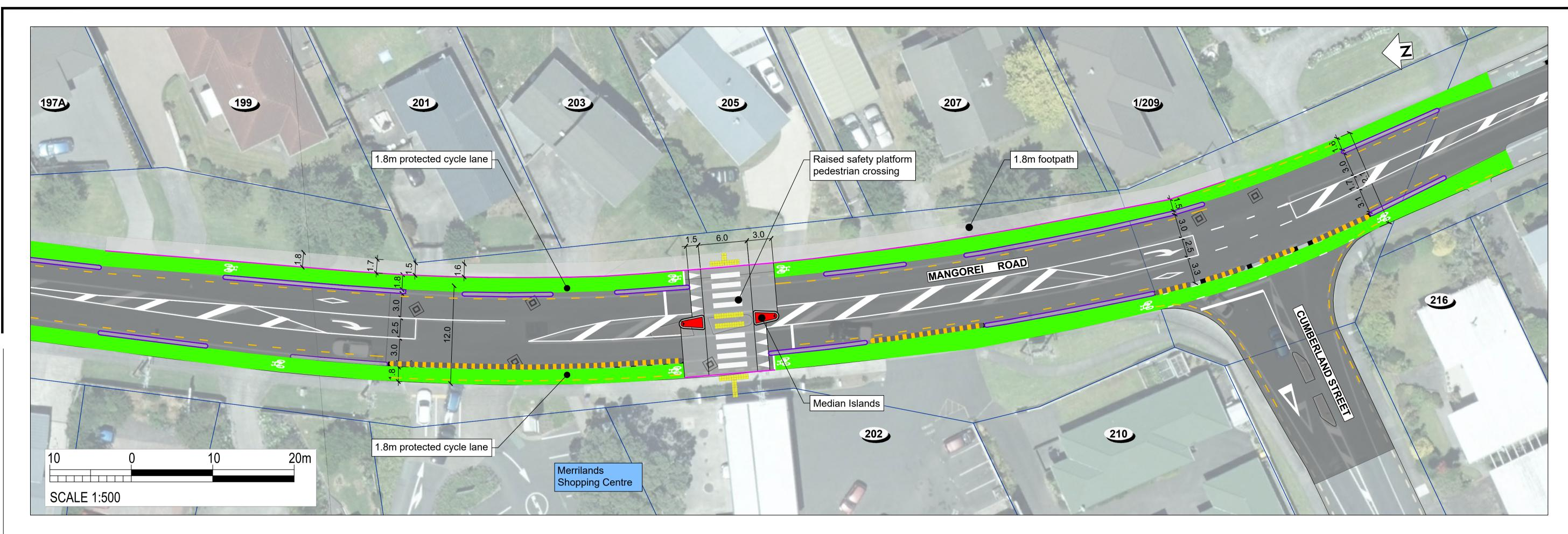
Mangorei Road: Merrilands Shopping Centre to New Plymouth Girls' High School

Page 05









CONSULTATION DRAWING THIS IS NOT A FINALISED DRAWING SET

> SCALE: 1:500 @ A3 (1:250 @ A1)

